I Mina'trentai Sais Na Liheslaturan Guåhan THE THIRTY-SIXTH GUAM LEGISLATURE BIII HISTORY 1/12/2021 1:24 PM

I Mina'trentai Sais Na Liheslaturan Guåhan BILL STATUS

BILL NO.	SPONSOR	TITLE	DATE INTRODUCED	DATE REFERRED	CMTE REFERRED	PUBLIC HEARING DATE	DATE COMMITTEE REPORT FILED	FISCAL NOTES	NOTES
21-36 (COR)		AN ACT TO TRANSFER ADMINISTRATIVE JURISDICTION OF LOT NUMBER 526NEW, CONSISTING OF 1,555,754 ± SQUARE METERS IN THE MUNICIPALITY OF MERIZO, FROM THE GOVERNMENT OF GUAM TO THE DEPARTMENT OF AGRICULTURE FOR THE PURPOSE OF DEVELOPING THE GUAM FOREST SYSTEM PLAN.	1:09 p.m.						Exhibit A

CLERKS OFFICE Page 1

, ,__

I MINA'TRENTAI SAIS NA LIHESLATURAN GUÅHAN 2021 (FIRST) Regular Session

Bill No. 21-36 (COR)

1

8

9

10

11

12

13

14

|--|

 $\mathbf{A}\mathbf{N}$ **ACT** TO TRANSFER **ADMINISTRATIVE JURISDICTION OF** LOT **NUMBER** 526NEW, CONSISTING OF 1,555,754 ± SQUARE METERS IN THE MUNICIPALITY MERIZO, **OF FROM** GOVERNMENT OF GUAM TO THE DEPARTMENT OF AGRICULTURE FOR THE PURPOSE OF DEVELOPING THE GUAM FOREST SYSTEM PLAN.

BE IT ENACTED BY THE PEOPLE OF GUAM:

Section 1. Legislative Findings and Intent. *I Liheslaturan Guåhan* finds that since the enactment of the Guam Forestry Legacy Act of 2012, implementation has been long delayed with the absence of designating land inventory for the purposes of protection and conservation of natural resources, natural habitats or ecosystems, and for developing, maintaining, and protecting these open space uses of land.

The Forestry Division of the Guam Department of Agriculture has actively pursued the planting of native trees for soil enrichment and erosion control in many parts of the island where flooding, wildfires, and other catastrophic events have caused long-lasting effects on natural resources, personal property, fish and marine life.

It is, therefore, the intent of *i Liheslaturan Guåhan* to fulfill the intent of the Guam Forestry Legacy Act of 2012 by transferring administrative jurisdiction of

- 1 land from the government of Guam to the Department of Agriculture whose mission
- 2 it is to conserve and protect our natural resources.
- 3 Section 2. Grant of Administrative Jurisdiction. Administrative
- 4 jurisdiction of Lot Number 526NEW in the Municipality of Merizo, consisting of
- 5 1,555,754 ± square meters and identified in the Land Registration Survey Map,
- 6 Drawing Number RRV90-011 (Exhibit A) is granted from the government of Guam
- 7 to the Department of Agriculture for the purpose of developing the Guam Forest
- 8 System Plan, pursuant to Article 5 of Chapter 63, Title 5, Guam Code Annotated.
- 9 **Section 3. Exemption from Appraisals.** § 2107(b) of Chapter 2, Title 2,
- 10 Guam Code Annotated, and Section 6.04(c)(4) of Otden Areklamenton i
- 11 Mina'trentai Sais na Liheslaturan Guåhan, relative to land appraisals, do not apply
- 12 to this Act.
- 13 **Section 4. Severability.** If any provision of this Act or its application to any
- person or circumstance is found to be invalid or contrary to law, such invalidity *shall*
- 15 not affect other provisions or applications of this Act that can be given effect without
- 16 the invalid provision or application, and to this end the provisions of this Act are
- 17 severable.

11.27.90

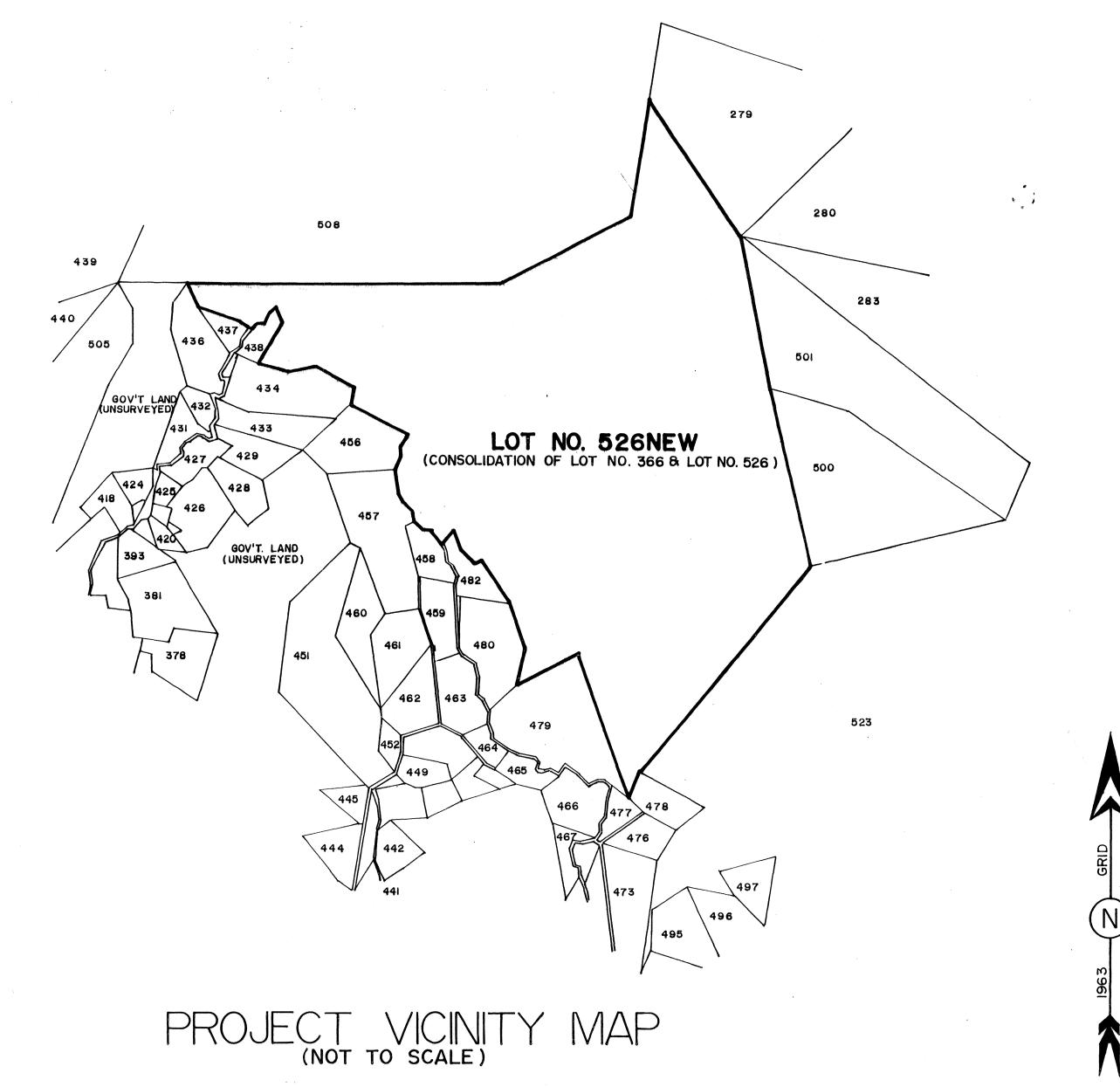
10-15-1

Date

10-15-90

LAND REGISTRATION SURVEY MAP LOT NO. 526NEW

(PLACE: Sasalaguan, Finansanta, & Siligin)
CONSOLIDATION OF LOT NO. 366 & LOT NO. 526
(SEE NOTE NO. 5 ON SHT. 2 OF 3)



2. DWG. NO. M-45, PREPARED BY NAVAL GOV'T. OF GUAM DATED SEPT. 16, 1936.

ROSARIO, CHIEF SURVEYOR L.M., MR. NICANOR CARINO, ACTING LAND ADMINISTRATOR, MR. RAY AFLAGUE, DIRECTOR L.M. MR. FRANK CASTRO,

AND MYSELF, ROBERT R. VENTURA CAME TO A CONCLUSION AND ALL AGREED THAT LOT NO. 366 MUNICIPALITY OF MERIZO, LEASED TO

MOTOROLA BE CONSOLIDATED WITH LOT NO. 526

NOW DESIGNATED AS LOT NO. 526 NEW

3. DWG. NO. M-49, PREPARED BY NAVAL GOV'T. OF GUAM DATED DEC. 15, 1936.

DWG. NO. 141-M-51 PREPARED BY NAVAL GOV'T. OF GUAM DATED SEPT. 23, 1939. DWG. NO. E4-72T687, LAND REGISTRATION SURVEY PLAT OF LOT NOS. 508 AND 509 CONSERVATION RESERVE, PREPARED BY DEPT. OF LAND MANAGEMENT

DWG. NO, 14-83T 205, LAND REGISTRATION SURVEY MAP OF LOT NO. 366, (MOTOROLA TOWER SITE), L.M. 195-FY83, PREPARED BY DEPARTMENT OF LAND MANAGEMENT, DOC. NO. 338974.

DWG. NO. RRV90-004, LAND REGISTRATION SURVEY MAP OF LOT NO. 523, L.M. 329-FY90, PREPARED BY RLS NO. 54, DOC. NO. 438737.

AUTHORITY:

LETTER OF AGREEMENT BETWEEN DEPARTMENT OF LAND MANAGEMENT, GOVERNMENT OF GUAM AND ROBERTO R. VENTURA & ASSOCIATES, RE-GISTERED ON MAY 22, 1990 UNDER REG. NO. C00660258, C00660259, & C00660260.

9, TITLE 14, GOV'T CODE OF GUAM AND REGULATIONS THEREUNDER ON THIS CERTIFICATE OF TERRITORIAL PLANNER CERTIFICATE OF SURVEYOR RTIFICAR I, ROBERTO R. VENTURA HEREBY CERTIFY THAT THIS MAP WAS PREPARED BY ME OR UNDER MY DIRECT SUPERVISION AND THAT IT IS BASED ON A FIELD SURVEY MADE IN CONFORMANCE WITH ALL APPLICABLE LAWS AND RESULATIONS. CUAIN ROBERT R. VENTURA REGISTERED LAND SURVEYOR NO. 54 LAND SURVEYOR - LAND PLANNER P. O. BOX 8645, TAMUNING GUAM 96911 TEL. NO. 477-0824 DATE DESCRIPTION APPROVED REV. LAND REGISTRATION SURVEY MAP MUNICIPALITY SEC. 4 BASIC LOT DATA SURVEY BASIC LOT NO. 526NEW J. T. / B. T. UNREGISTERED P. M. JR. IN THE NAME OF RESEARCHED BY: D. V. L. G. JUNE 1990 GOVERNMENT CHECKED BY: R. R. V. AUGUST 1990

CHECKED BY:

Duy

JN-675-11-90

Sheet I of 3

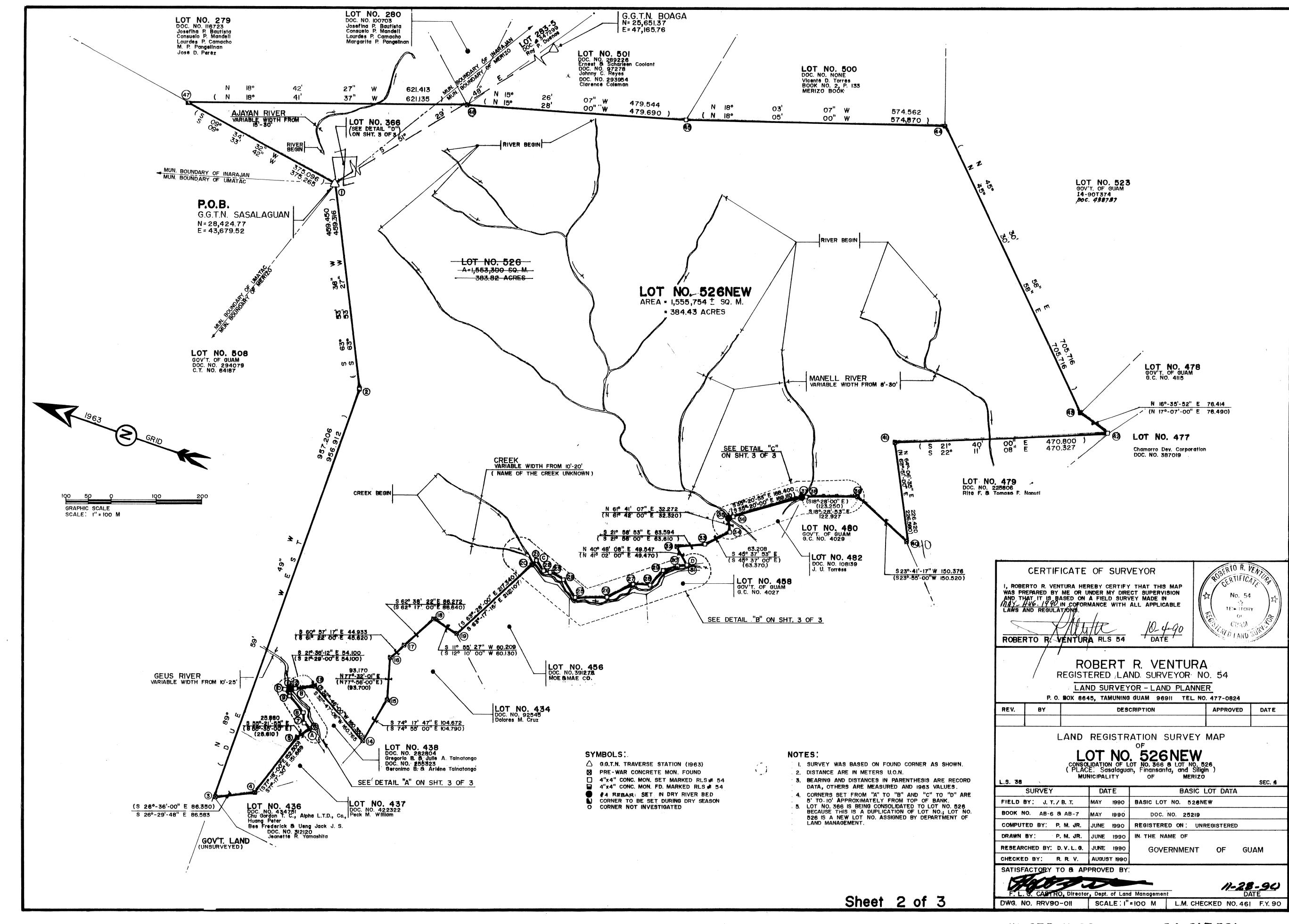
14-91T391

SCALE: I"=100 M

11-28-90 DATE

L.M. CHECKED NO. 461 F.Y. 90





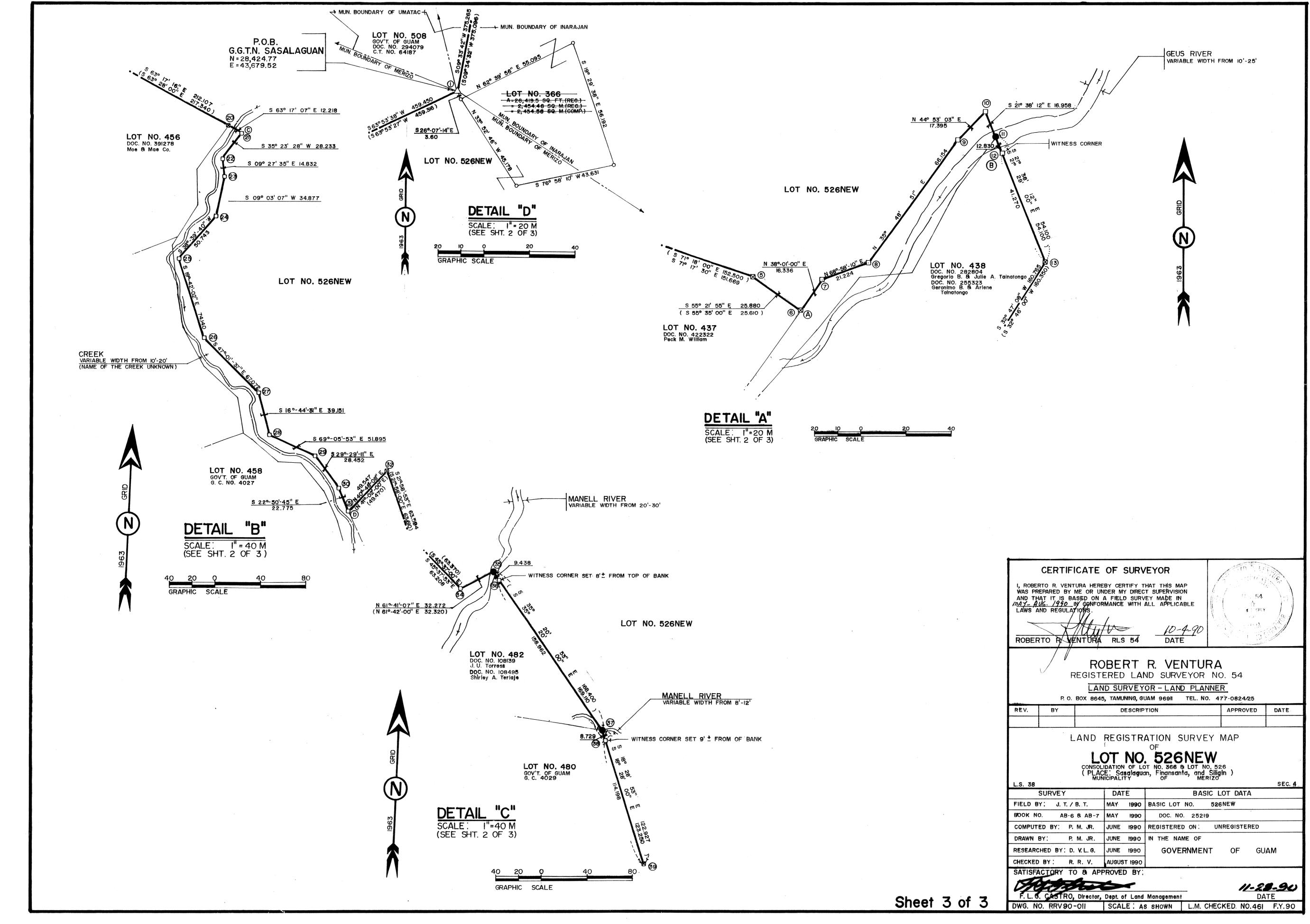


EXHIBIT A